



Deltares

Climate change impacts on low water

First messages from the 6th IPCC report for Europe and the CHR research agenda

Judith ter Maat IWRM and water security expert at Deltares Member of the CHR

Some first, high-level messages from the 6th IPCC report

SIXTH ASSESSMENT REPORT Working Group I – The Physical Science Basis INTERGOVERNMENTAL PANEL ON CLIMATE CHARGE



The WG-1 report in numbers

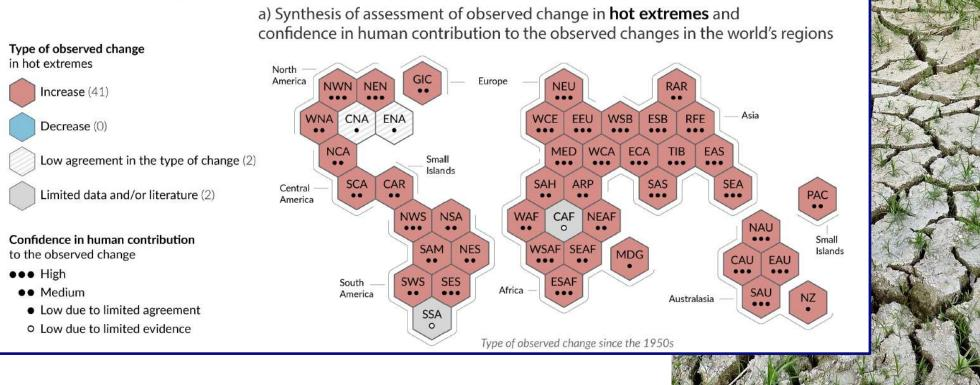
Author Team 234 authors from 65 countries 28% women, 72% men 30% new to the IPCC

Why a new report?

- · Science has evolved
 - (most papers are newbies)
- Climate has evolved
 - (we've seen a lot of events)
- Society has evolved
 - (we have a Paris treaty now)

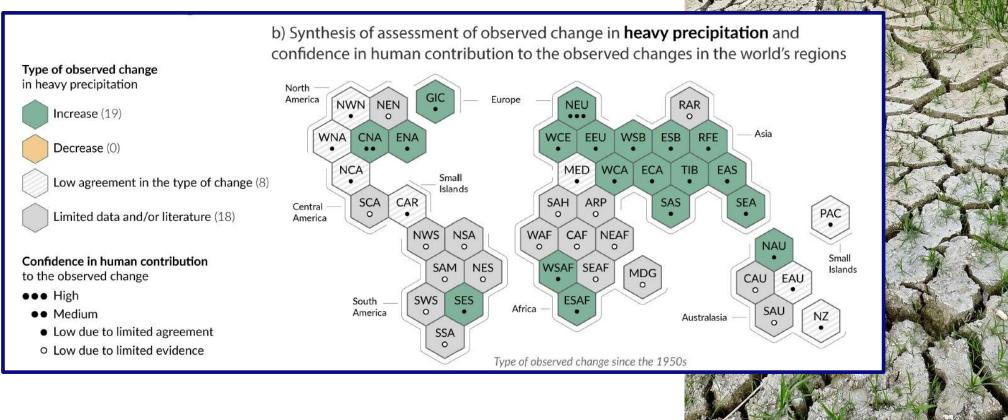
Government Distribution

Climate change is **already** affecting every inhabited region on Earth, in multiple ways.



AR6 Summary for Policy Makers

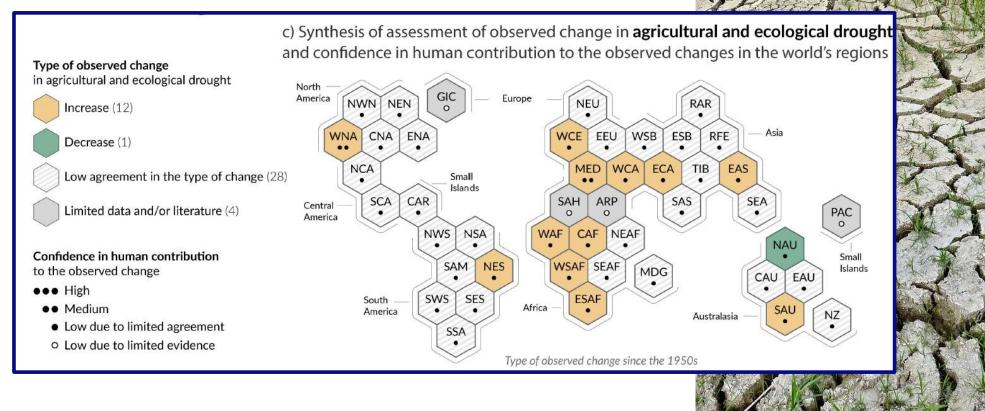
Climate change is **already** affecting every inhabited region on Earth, in multiple ways.



Deltares

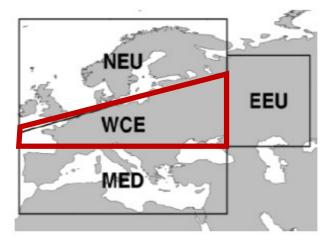
AR6 Summary for Policy Makers

Climate change is **already** affecting every inhabited region on Earth, in multiple ways.





AR6 Summary for Policy Makers


River discharge and fresh water supply



- Warmer
- Wetter
- More extreme temperature and precipitation
- Increased flood likelihood
- Less snow and glaciers







Climate change (ASG Rheinblick II)

- Mountain/basin hydrology
- Glacier and snow melt
- More detailed calculations for floods and droughts

Sediment

- Understanding
- physics Recommendation for
- sediment
- management

Land-water use/ Socioeconomics (SES)

- Socio-economic scenarios
- Water demand and water distribution Impact on Rhine discharge

"Synthesis"

- Integrated overview / Synthesis problem statement and future risks and uncertainties
- Together with Rhine committees and other stakeholders to present meaningful indicators
- Engaging researchers; knowledge exchange

The CHR research agenda

The International Commission for the Hydrology of the Rhine basin (CHR) is an organization in which the scientific institutes of the Rhine riparian states formulate joint hydrological measures for sustainable development of the Dhiphthe Bicardo Smit

CHR Information System

Melt water from glaciers and snow is missing in the future More often low-water situations in the Rhine from Basel to the North Sea will occur. We need to be prepared for longer extreme drought periods and more extreme events.

The CHR research messages

Photo Ricardo Smit

Fraction Snow and Glacier melt in the discharge of the Rhine and its tributaries in a changing climate (ASG)

- With its source in the Alps, the hydrological regime of the Rhine is influenced by meltwater in spring and summer.
- Under the influence of a warming climate the surface of glaciers in the Alps is rapidly shrinking.
- Climate change influences weather patterns and also the distribution of solid and liquid precipitation.
- This is important for water availability in the entire catchment area.

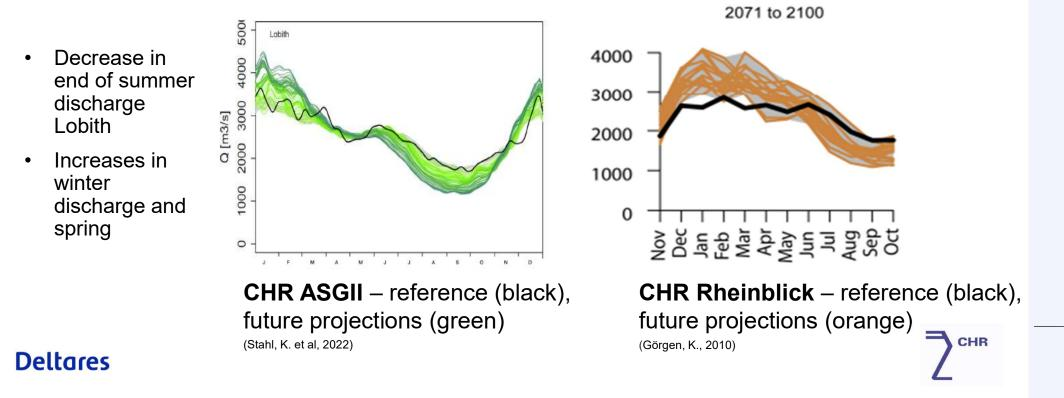
ASG1 (past) and ASG2 (future) studies conducted by Uni Freiburg, Uni Zurich and Hydron (project duration 2012-2016 resp. 2018-2022).



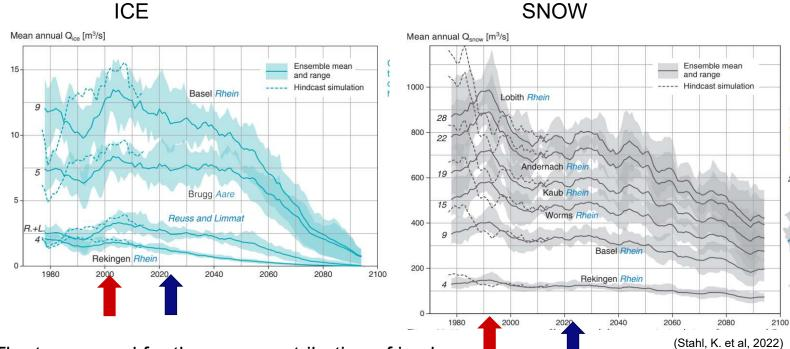
ASG II projections in line with earlier projections from Rheinblick II

Selection from EURO-CORDEX for Rhine river flow projections:

- Only RCP8.5 considered (worst case)
- A number of scenarios (7) from the CORDEX ensemble developed for Europe were used.



ASG2: results (1): ice and snow



The turnaround for the max. contribution of ice has already passed. Similar is valid for snow.

The fraction of ice melt is rapidly decreasing after 2045 and almost disappear by the end of the century.

Deltares

Снв

ASG2: results (2): low flow

Around 2045, a turnaround starts, which may lead to a 23% lower minimum discharge at Lobith in 2100.

Conclusion: Based on used models/scenarios (RCP8.5), we may assume that the total stream flow will be stable - also in the long run - and that the low flows will remain in the familiar range during the next three decades, after which they will decrease quite rapidly during the next 50 years.

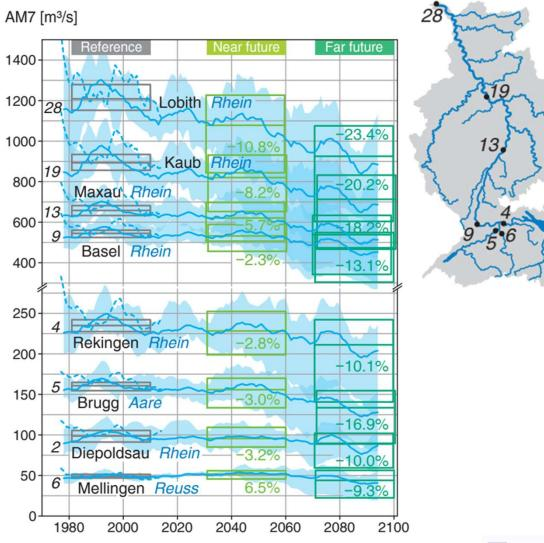


Figure 18. Time series of modeled low flows (annual 7-day-minima, AM7) at gauging stations in the Rhine basin (11-year moving averages).

CHR

(Stahl, K. et al, 2022)

ASG2: results (3): impact for navigation example

Assumptions: Impaired navigation based on gauge Kaub

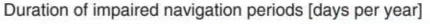
Water level below 78cm (GIW 2015) GIQ =784 m³/s

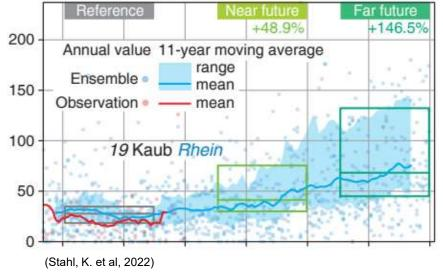
Exceedance of HSW: Hochwassermarke I (water level > 460 cm, Q > 3445 m³/s)

Based on these applicable thresholds, restrictions to navigation could prevail, on average, for more than two months per year at the end of the century.

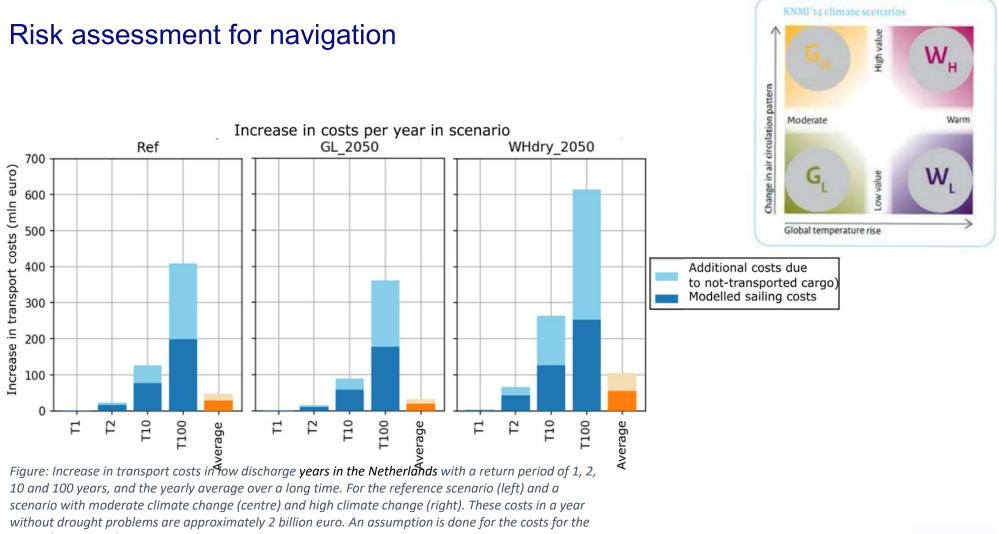
Report available on CHR website

Deltares





2снв



cargo that cannot be transported over water.

Deltares

(De Jong, J., Van der Mark, R. and others, 2022)

2 снв

Melt water from glaciers and snow is missing in the future More often low-water situations in the Rhine from Basel to the North Sea. We need to be prepared for longer extreme drought periods and more extreme events.

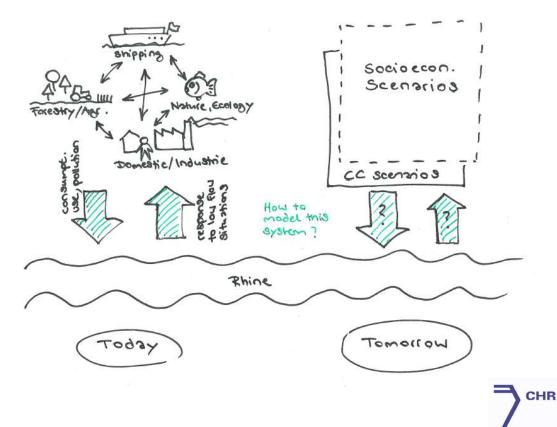
Growing water demand from nature, society and economic sectors will increase low flow risks Cross-sectoral linkages and trade-offs in water use and allocation under climate change must be identified and incorporated in river basin planning.

Photo Ricardo Sn

The CHR research messages

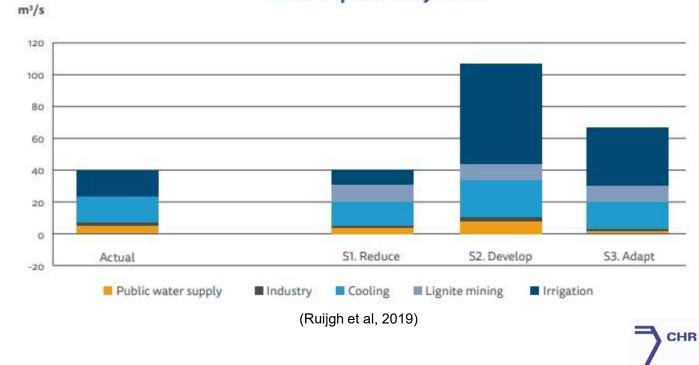
Socio-Economic Scenarios

- Project duration: 2013 ... (Deltares, Netherlands, with BfG and others)
- Several results online available on CHR website, e.g.:
 - Integrated overview
 - RIBASIM scenario tool development report



First integrated overview of effects of socio-economic scenarios on the discharge of the Rhine (2019) – expert workshop and open data

Under future scenarios, water consumption in the Rhine river basin could increase from **50-75 m3/s to 200-250 m3/s in summer**.



Yearly water consumption per sector under various scenarios based on preliminary results

Deltares

19

Modelling "What if...?" scenarios – CHR SES and EU Stars4Water



(Figure RIBASIM scenario planning tool (Van der Krogt, W. et al, 2022)

Deltares

CHR

Melt water from glaciers and snow is missing in the future More often low-water situations in the Rhine from Basel to the North Sea. We need to be prepared for longer extreme drought periods and more extreme events.

Growing water demand from nature, society and economic sectors will increase low flow risks Cross-sectoral linkages and trade-offs in water use and allocation under climate change must be identified and incorporated in river basin planning.

Catalyzing collaborative actions for fair and sustainable use of the river system and adaptation to climate change Evidence-based support for informed decision making require data sharing and open information system.

The CHR research messages

Photo Ricardo Smit

CHR information system - making datasets from/for research available

KHR Infosystem Place name, street name, district name, POI, etc. Measure C Draw Query map features ¥ Export \sim Maps < Share ▲ Language selector ∨ < Collapse Basel Rheinha

KHR Infosystem Х

KHR Infosystem

CHR's Strategy

Vision

Agreed working and funding structures are available within the Rhine-bordering countries. These allow the CHR to continually generate adequate and future-oriented scientific knowledge pertaining to the hydrology of the Rhine, for the targeted use of policy-makers and stakeholders. The CHR is a leading worldwide example of successful and peaceful international collaboration when it comes to transboundary river basins.

Mission

The CHR provides a scientific knowledge base for the hydrology of the Rhine catchment area, conducting both solicited and unsolicited research. The CHR makes these results available to scientists, decision-makers and stakeholders in the region. Consequently, we are focussing on advising politically-active and technically-oriented organizations, such as the International Commission for the Protection of the Rhine (ICPR) and the Central Commission for Navigation of the Rhine (CCNR), to support them with reliable science-based information for the implementation of guidelines, policy, management and decision-making.

Don't show again

22

1

More information? <u>Publications | International</u> <u>Commission for the Hydrology of the Rhine basin</u> (CHR) (chr-khr.org)

